

### Automated briefing prepared for N113AC flying from EGKA to EDLW on 100207 at 0900

Best printed with top and bottom page margins set to 0.25"

# Airport Information and Observations (source: DAFIF®/GCM and NOAA ADDS)

### **DEPARTURE**

name

Shoreham (EGKA/ESH)

Shoreham-by-Sea, England, United Kingdom

50°50'08"N 0°17'50"W

elevation

7 ft (2 m)

no. of runways

name

location

Germany

elevation

sunrise

1 of 7

Wickede (EDLW/DTM)

sunrise 07:26Z 17:04Z

**DESTINATION** 

**Dortmund, North** 

Rhine-Westphalia,

51°31'05"N 7°36'44"E

425 ft (130 m)

sunset

16:30Z

no. of runways 1

06:56Z

THE LOCAL

Photo may not be current and should not be used for surface operations.

#### latest observations

- NOTICE: Information is more than 5 hours old.
- Winds from the N (350 degrees) at 6 knots (7 MPH; 3.1 m/s).
- Visibility greater than 7 miles (11+ km).
- Ceiling at least 12,000 feet AGL.
- Sky conditions few clouds at 1400 feet AGL.
- Temperature 5°C (41°F), dew point 4°C (39°F) [RH = 93%].
- · Pressure 30.06 inches Hg (1018 hPa).

### Point-to-point GC calculations: 301nm bearing 79° (02:27)

U.S. Navy, NGA, GEBCO, DigitalGlobe, GeoContent, Geo Photo may not be current and should not be used for surface operations.

latest observations

- **NOTICE**: Information is more than 2 hours old.
- Winds from the N (360 degrees) at 3 knots (3 MPH; 1.5 m/s).
- · Ceiling 300 feet AGL.
- Sky conditions broken clouds at 300 feet AGL
- Temperature 1°C (33°F), dew point 1°C (33°F) [RH = 100%1.
- Pressure 30.03 inches Hg (1017 hPa).



# Automated briefing prepared for N113AC flying from EGKA to EDLW on 100207 at 0900

Best printed with top and bottom page margins set to 0.25"

# **Departure and Destination Weather**

(source: NOAA ADDS)

**EGKA** 

NOTICE: More than 3 hours old.

AMD EGKA 061925Z 0618/0621

metar data (last 4)

NOTICE: More than 1 hour old.

EGKA 062150Z NIL

EGKA 062050Z NIL

EGKA 061950Z NIL

EGKA 061850Z NIL

**EDLW** 

taf data

NOTICE: More than 5 hours old.

EDLW 061700Z 0618/0622 03006KT 1500 BR SCT003 BKN005 TEMPO 0618/0622 0500 DZ FG BKN002 metar data (last 4)

EDLW NIL

EDLW 062050Z 36003KT 0800 R06/1500N FG BKN003 01/01 Q1017 RMK ATIS L

EDLW 062020Z 03003KT 0800 R06/1400N FG BKN002 00/00 Q1017 RMK ATIS K

EDLW 061950Z 05003KT 0800 R06/1300N FG BKN001 00/00 Q1017 RMK ATIS J

# **Alternate Destination Weather**

(source: NOAA ADDS)

**EDLP** 

taf data

taf data

NOTICE: More than 5 hours old.

EDLP 061700Z 0618/0622 VRB03KT 0100 FG OVC000 TEMPO 0618/0622 0500 FG BKN002 PROB30 TEMPO 0618/0622 1100 BR BKN005 metar data (last 4)

EDLP 062220Z VRB02KT 0100 R24/0250N FG VV/// 00/M07

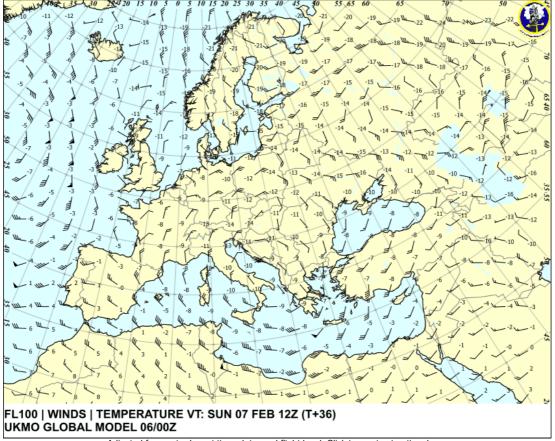
EDLP 062150Z 02002KT 0100 R24/0250N FG VV/// 00/M03 Q1017 RMK RWY24 TRL60 RU ATIS I

EDLP 062120Z 27002KT 0100 R24/0225N FG VV/// 00/M05 Q1017

EDLP 062050Z 29001KT 0100 R24/0250N FG VV/// 00/M06 Q1016 RMK RWY24 TRL60 RU ATIS J

2 of 7  $06/02/2010 \ 22:53$ 

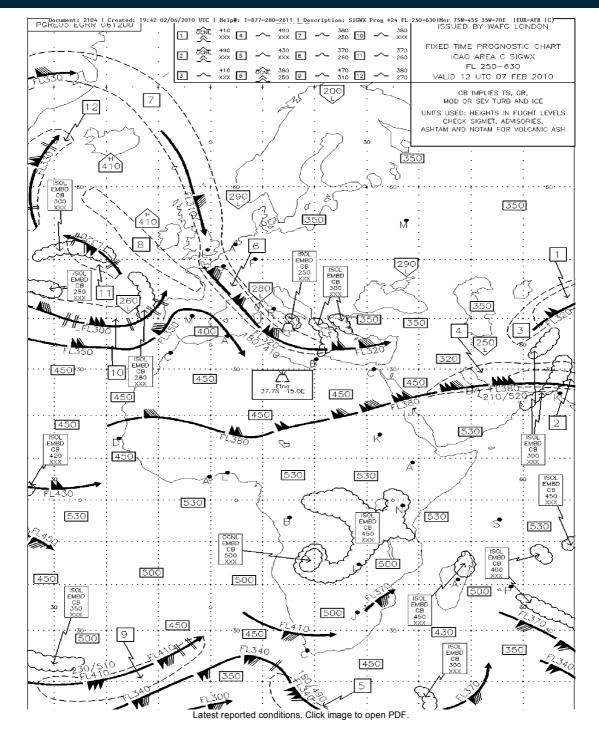
# European Winds Aloft Forecast (source: OWS Sembach)



Adjusted for most relevant time, date, and flight level. Click image to view time-loop.

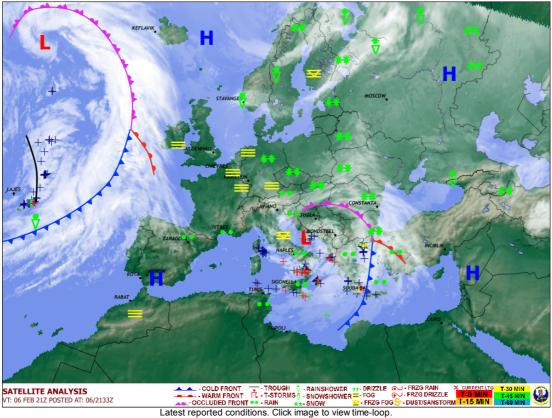
06/02/2010 22:53

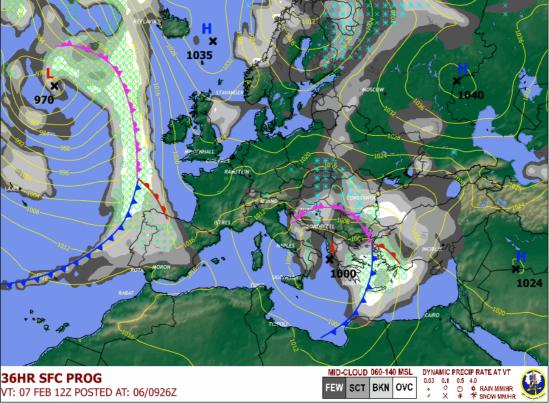
# European SIGWX Prognostic Chart (source: NOAA ADDS)



4 of 7 06/02/2010 22:53

# **European Satellite and Surface Analysis** (source: OWS Sembach)





Adjusted for most relevant time and date. Click image to view time-loop.

5 of 7 06/02/2010 22:53

## **Departure and Destination NOTAMS**

(source: FAA NAIMES PilotWeb)

#### **EGKA SHOREHAM**

C0758/10 - GRASS RWY 07/25 AND 13/31 CLSD TO FIXED WING AIRCRAFT DUE WATERLOGGING. 31 JAN 10:43 2010 UNTIL 14 FEB 19:00 2010 ESTIMATED. CREATED: 31 JAN 10:44 2010

C0757/10 - IBN 'SH' U/S. 31 JAN 10:40 2010 UNTIL 14 FEB 19:00 2010 ESTIMATED. CREATED: 31 JAN 10:42 2010

#### **EDLW DORTMUND**

C3384/09 - ILS GP RWY 24 RESTRICTED. USABLE ONLY BTN 6 DEG NORTH AND 8 DEG SOUTH. 17 DEC 13:49 2009 UNTIL 17 MAR 23:59 2010 ESTIMATED. CREATED: 17 DEC 13:49 2009

C3326/09 - DORTMUND-WICKEDE NDB DWI 357 ON TEST, DISREGARD ALL SIGNALS. 14 DEC 06:03 2009 UNTIL 14 MAR 23:59 2010 ESTIMATED. CREATED: 14 DEC 06:04 2009

C2107/09 - OCA(H) VALUES CHANGED AS FOLLOWS: VOR RUNWAY 06: A 930 (510), B 930 (510), C 930 (510), D 930 (510) VOR RUNWAY 24: A 880 (480), B 880 (480), C 880 (480), D 880 (480) REF. AIP AD2- EDLW 4-3-1, 4-3-2. 25 AUG 14:44 2009 UNTIL PERM. CREATED: 25 AUG 14:45 2009

 $\tt C1905/08$  - NDB APCH RWY 24 AND RWY 06 SUSPENDED. REFER AIP AD 2 EDLW 4-4-1 AND 4-4-2, DATE 16 FEB 2006. 16 OCT 10:28 2008 UNTIL PERM. CREATED: 28 FEB 07:16 2009

C0396/10 - DORTMUND TWR FREQ 386.950MHZ OUT OF SERVICE. 01 FEB 12:00 2010 UNTIL PERM. CREATED: 01 FEB 12:01 2010

CO069/10 - NEW CRITICAL AREAS FOR ILS RWY 24 AT EDLW HAVE BEEN SET IN FORCE. DUE TO POSSIBLE SHORT TIME ILS INTERFERENCE CAUSED BY PRECEDING LDG ACFT. THE FLW PROCEDURE WILL APPLY DURING ILS OPS TO SUCCEEDING APPROACHING ACFT ON THE ILS OR PLANNED FOR THE ILS APCH. CAT I A) WHEN IT IS EXPECTED BY ATC THAT THE PRECEDING LANDING ACFT WILL TAXI THROUGH THE CRITICAL AREA OF THE ILS LOCALIZER, THE FLW INFO WILL BE ISSUED TO THE OTHER APPROACHING ACFT ON TWR OR APP FREQ: 'EXPECT SHORT-TIME ILS INTERFERENCE' B) THE TAXI PROCESS SHALL BE EXECUTED WITHOUT DLA. ADDN PROVISIONS FOR ALL WEATHER OPERATIONS CAT II: C) THE CRITICAL AREA OF THE ILS LOCALIZER SHALL BE VACATED AT THE LATEST WHEN SUCCEEDING APPROACHING ACFT IS ON FINAL AT 4NM FROM TOUCHDOWN. OTHERWISE A MISSED APPROACH PROCEDURE WILL BE INSTRUCTED BY ATC. 06 JAN 09:53 2010 UNTIL 31 MAR 23:59 2010 ESTIMATED. CREATED: 06 JAN 09:54 2010

C0068/10 - NEW CRITICAL AREAS FOR ILS RWY 06 AT EDLW HAVE BEEN SET IN FORCE. DUE TO POSSIBLE SHORT TIME ILS INTERFERENCE CAUSED BY PRECEDING LDG ACFT. THE FLW PROCEDURE WILL APPLY DURING ILS OPS TO SUCCEEDING APPROACHING ACFT ON THE ILS OR PLANNED FOR THE ILS APCH. CAT I A) WHEN IT IS EXPECTED BY ATC THAT THE PRECEDING LANDING ACFT WILL TAXI THROUGH THE CRITICAL AREA OF THE ILS LOCALIZER, THE FLW INFO WILL BE ISSUED TO THE OTHER APPROACHING ACFT ON TWR OR APP FREQ: 'EXPECT SHORT-TIME ILS INTERFERENCE' B) THE TAXI PROCESS SHALL BE EXECUTED WITHOUT DLA. ADDN PROVISIONS FOR ALL WEATHER OPERATIONS CAT II: C) THE CRITICAL AREA OF THE ILS LOCALIZER SHALL BE VACATED AT THE LATEST WHEN SUCCEEDING APPROACHING ACFT IS ON FINAL AT 4NM FROM TOUCHDOWN. OTHERWISE A MISSED APPROACH PROCEDURE WILL BE INSTRUCTED BY ATC. 06 JAN 09:49 2010 UNTIL 31 MAR 23:59 2010 ESTIMATED. CREATED: 06 JAN 09:49 2010

C0042/10 - OM ILS RWY 24 OUT OF SERVICE. DISREGARD ALL SIGNALS. 04 JAN 12:36 2010 UNTIL 04 APR 23:59 2010 ESTIMATED. CREATED: 04 JAN 12:37 2010

F0128/10 - WIND POWER PLANT ERRECTED 1NM S OF UNNA PSN 513043N 0074050E, ELEV 783FT/238FT AGL. NOT MARKED AND LIGHTED. PUBLICATION ON RELATING CHARTS WILL FOLLOW. VFR ARR/DEP ECHO AFFECTED.) DUPE. 15 JAN 12:10 2010 UNTIL PERM. CREATED: 15 JAN 12:11 2010

### **EDLP PADERBORN LIPPSTADT**

C3496/09 - TRIGGER NOTAM TO PERM AIP AIRAC AMDT 14 EFFECTIVE 17 FEB 2010. CHANGES TO INSTRUMENT APCH CHARTS. 11 FEB 00:00 2010 UNTIL 28 FEB 23:59 2010. CREATED: 30 DEC 11:34 2009

C3281/09 - MSA SECTOR 065 DEG TO 145 DEG RAISED TO 2500FT MSL. REF AIP AD2 EDLP 4-2-1, 4-2-2, 4-4-1, 4-4-2, 5-7-3, 5-7-5. 08 DEC 10:26 2009 UNTIL PERM. CREATED: 08 DEC 10:27 2009

C2429/09 - OCA(H) VALUES CHANGED AS FOLLOWS: NDB RWY 06: A 1200 (510), B 1200 (510), C 1200 (510), D 1200 (510) FT. RNAV (GPS) RWY 06: A 1200 (510), B 1200 (510), C 1200 (510), D 1200 (510) FT. DUE TO NEW OBSTACLE SURVEY. AIP AD 2 EDLP 4-4-2, 4-6-2 REFER. 24 SEP 00:00 2009 UNTIL PERM. CREATED: 22 SEP 06:28

C0375/10 - TWYS B,C,F,G,L AND M CLOSED, DUE TO SNOW. 31 JAN 14:03 2010 UNTIL 08 FEB 23:59 2010. CREATED: 31 JAN 14:03 2010

C0153/10 - ILS GP RWY 24 ONLY USEABLE WITHIN LATERAL SECTOR 230 AND 244 DEG. 12 JAN 08:03 2010 UNTIL 28 FEB 23:59 2010. CREATED: 12 JAN 08:03 2010

C0076/10 - NEW CRITICAL AREAS FOR ILS RWY 24 AT EDLP HAVE BEEN SET IN FORCE. DUE TO POSSIBLE SHORT TIME ILS INTERFERENCE CAUSED BY PRECEDING LDG ACFT. THE FLW PROCEDURE WILL APPLY DURING ILS OPS TO SUCCEEDING APPROACHING ACFT ON THE ILS OR PLANNED FOR THE ILS APCH. CAT I A) WHEN IT IS EXPECTED BY ATC THAT THE PRECEDING LANDING ACFT WILL TAXI THROUGH THE CRITICAL AREA OF THE ILS LOCALIZER, THE FLW INFO WILL BE ISSUED TO THE OTHER APPROACHING ACFT ON TWR OR APP FREQ: 'EXPECT SHORT-TIME ILS INTERFERENCE' B) THE TAXI PROCESS SHALL BE EXECUTED WITHOUT DLA. 06 JAN 10:17 2010 UNTIL 31 MAR 23:59 2010 ESTIMATED. CREATED: 06 JAN 10:18 2010

C0075/10 - NEW CRITICAL AREAS FOR ILS RWY 06 AT EDLP HAVE BEEN SET IN FORCE. DUE TO POSSIBLE SHORT TIME ILS INTERFERENCE CAUSED BY PRECEDING LDG ACFT. THE FLW PROCEDURE WILL APPLY DURING ILS OPS TO SUCCEEDING APPROACHING ACFT ON THE ILS OR PLANNED FOR THE ILS APCH. CAT I A) WHEN IT IS EXPECTED BY ATC THAT THE PRECEDING LANDING ACFT WILL TAXI THROUGH THE CRITICAL AREA OF THE ILS LOCALIZER, THE FLW INFO WILL BE

6 of 7 06/02/2010 22:53

ISSUED TO THE OTHER APPROACHING ACFT ON TWR OR APP FREQ: 'EXPECT SHORT-TIME ILS INTERFERENCE' B) THE TAXI PROCESS SHALL BE EXECUTED WITHOUT DLA. 06 JAN 10:13 2010 UNTIL 31 MAR 23:59 2010 ESTIMATED. CREATED: 06 JAN 10:13 2010

To view extended NOTAMS with enroute and ARTCC/UIR/FIR information click here.

7 of 7